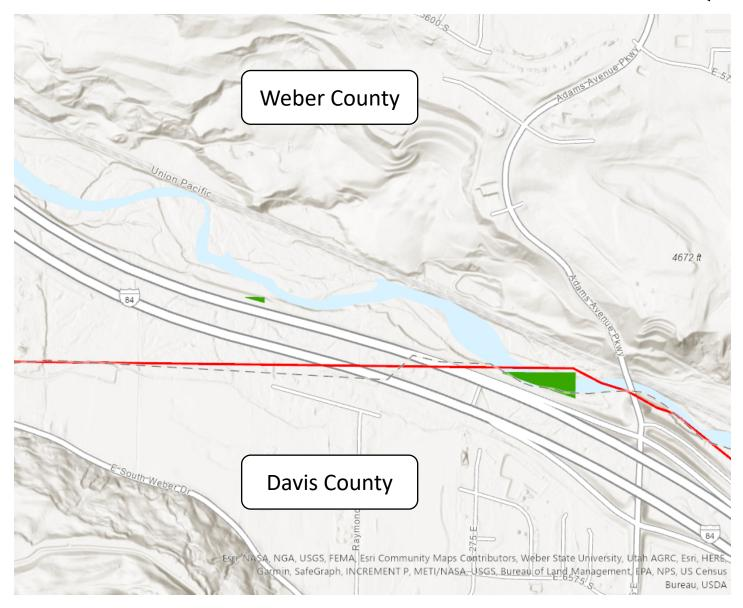
PROPOSED LAND ACQUISITION ALONG THE WEBER RIVER

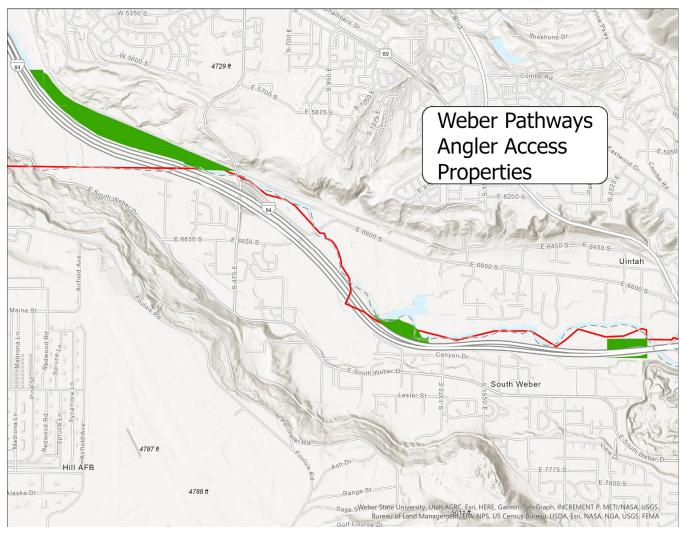


LOCATION OF PROPOSED LAND ACQUISITION



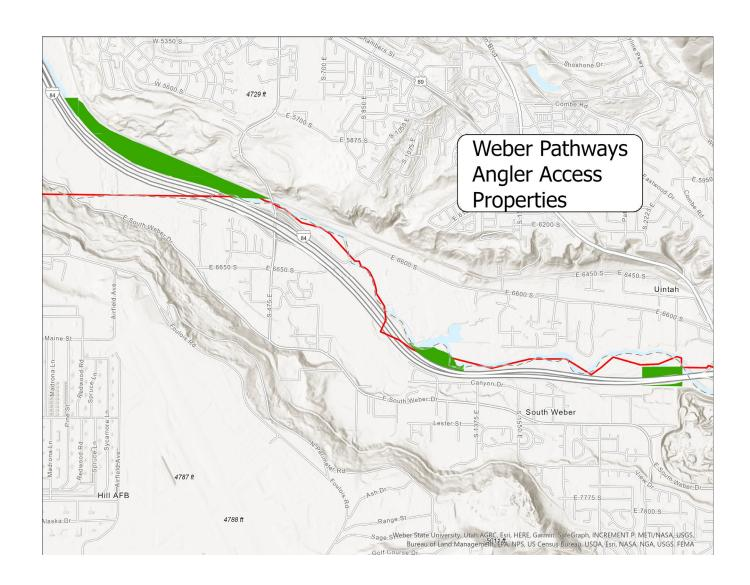
WEBER PATHWAYS ANGLER ACCESS AREA

- Currently contains approximately 42.70 acres
- Managed specifically for angler access and outdoor recreation opportunities for the public



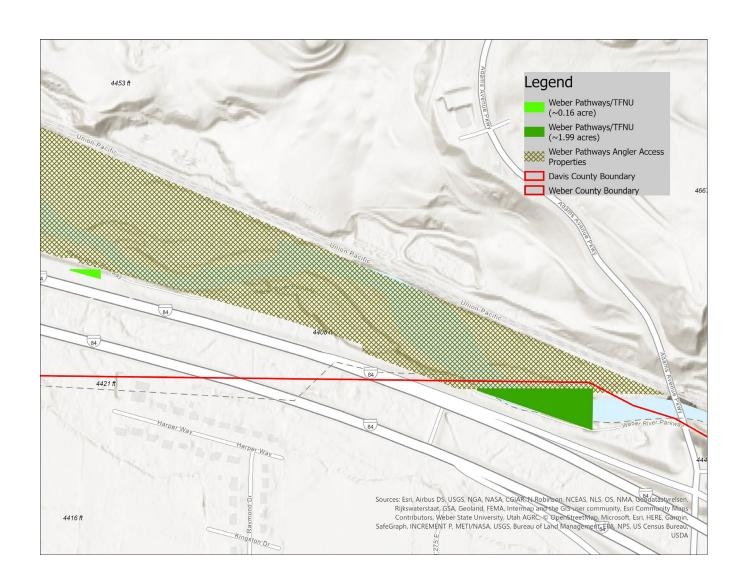
GOALS OF ACQUISITION

- Ensure continued angler access to the Weber River
- Maintain public access to Weber Pathways/Trails Foundation of Northern Utah trail network
 - Wildlife and outdoor recreational activities



PARCELS TO BE ACQUIRED

- UDWR proposes to acquire 1 parcel in Weber Co., and acquire 1 parcel acres in Davis Co.
 - Weber Co.: ~0.16 ac. from private to state
 - Davis Co.: ~1.99 ac. from private to state



THANK YOU

QUESTIONS?



