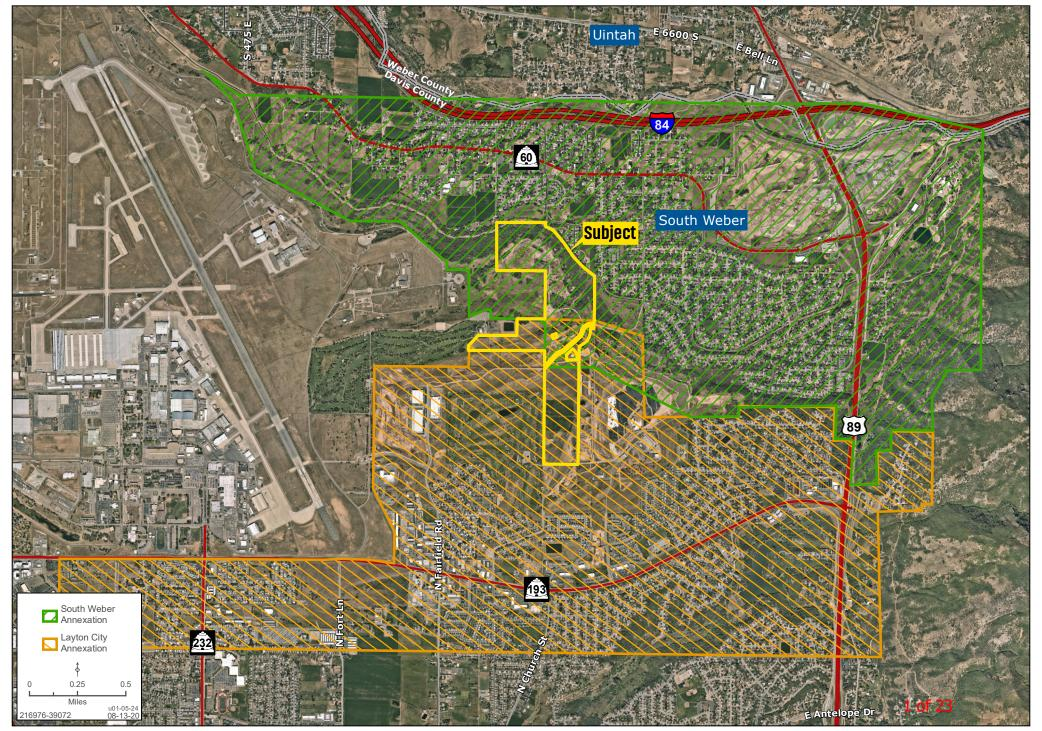
ANNEXATION MAP

Zachary Hartman | 801.704.1626 | www.landadvisors.com





PETTY FAMILY FARM



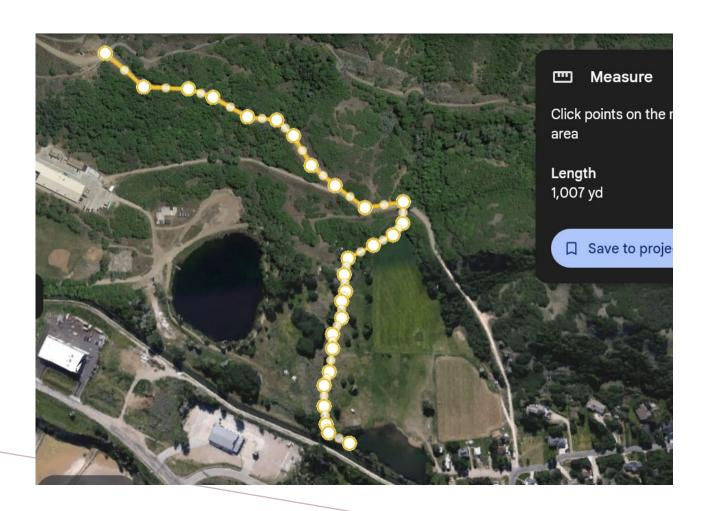
HOW IT STARTED

TONNCO WAS AWARDED THE CONTRACT TO COMPLETE THE EAST BENCH WATERLINE PROJECT.

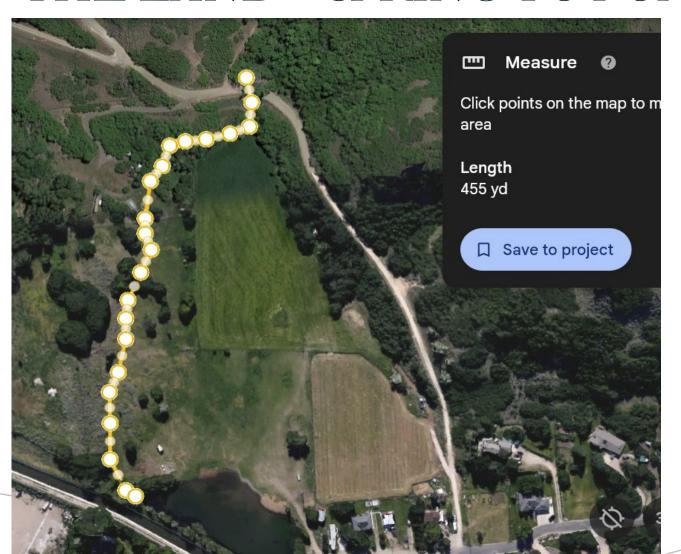
Under the direction of Weber
Basin Water (who holds an
easement through the property)
they changed the grade in the
road and that created the
problems we are discussing
today.



ROUTE OF WATER DRAINAGE



LAY OF THE LAND – SPRING TO POND



FALL STORMS WASHED OUT THE ROAD TO THE SPRING



September 12, 2023

CONTINUED FLOODING — STARTED AT CHANGE IN GRADE AT JOBCORP PROPERTY

9/12/23 Road to the spring (facing east)



2/2/24. Slightly different angle (facing northeast)



EASTERN NORTH PASTURE

SEPT 2023



NORTH PASTURE

JAN 2024




NORTH PASTURE

Sept 2023

Sept 2023





WESTERN PART OF NORTH PASTURE

Jan 19, 2024


Feb 2, 2024





BARN AND ROUND PEN

Sept 2023



Sept 2023



BY BLACKBERRIES - SEPT 2023



INLET TO THE POND - SEPT 2023



WHAT'S LEFT OVER

Sept 2023 — Barn area



Sept 2023 — Barn area



NORTH PASTURE - WHAT'S LEFT BEHIND


Sept 2023



Sept 2023



Near barn



Near round pen




2/25/24 Inlet to Pond



2/25/24 Inlet to Pond



Inlet into the pond



Inlet into the pond



2/25/24 - Pond




2/25/24 - Pond



AFTER A FAMILY MEETING WITH CITY STAFF AND TONNCO IN NOV 2023

This is the "solution" that was implemented and not signed off on by the family. The spring is still full, and tiny rock dams were installed that provided no water percolation or drainage benefit of any kind.





AFTER AN EMAIL TO THE CITY AND A PHONE CALL WITH WEBER BASIN WATER DISTRICT-2/5/24



WHAT
WE'RE
TRYING TO
PRESERVE

